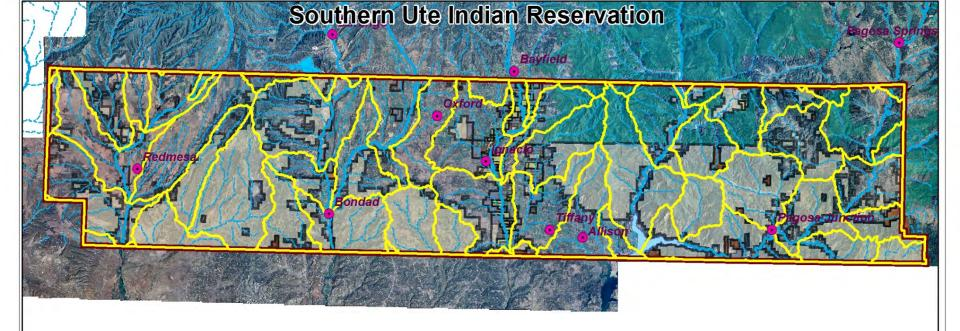
## Southern Ute Indian Injoe Water Cularity Proofcan Prepared for

EPA "Developing Southwest Wetland Programs for Tribes, Monitoring, Assessing, and Protecting Wetlands" Workshop

November 5th-8th 2013 Albuguerque, NM







- The Reservation is a checkerboard of Tribal Trust Lands and Fee Land (Private Land)
- The exterior boundary encompasses about 710,000 acres with 308,000 acres of Tribal Trust Lands
- 7 major rivers flow through the Reservation





## Water Quality Program information

- Greated in 1992.
- §106 point-source program.
  - §319 nonpoint source program (began in 1996).
  - Assists EPA with §401 certification.
  - Assists EPA with NPDES permit consultation
  - Currently working on water quality standards for the SUIR.
  - Conducts extensive education and outreach.
  - Works with local watershed groups.
  - Implements BMP's to improve water quality.

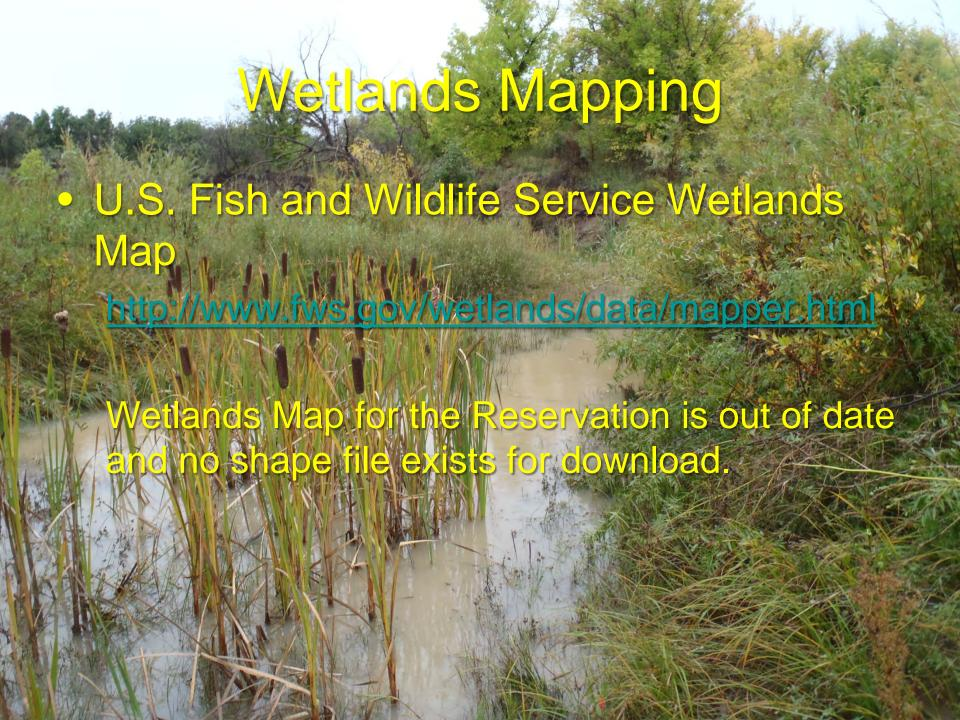


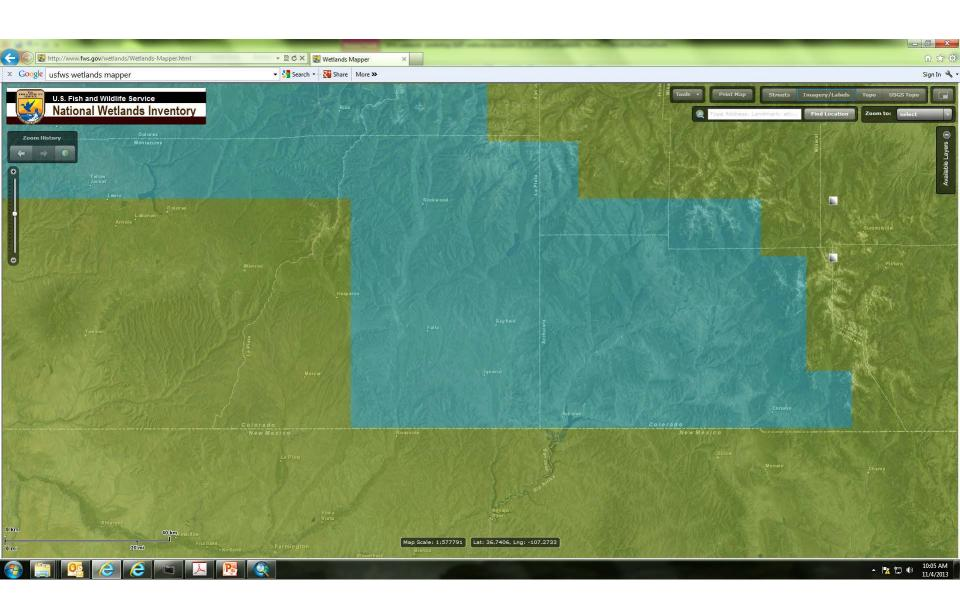


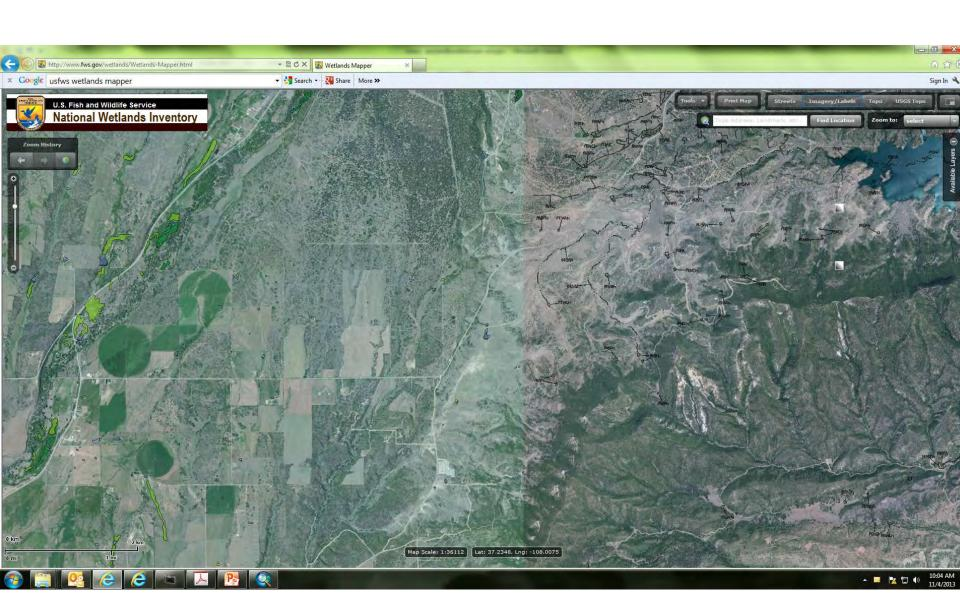
 Identify Needed Trainings for WQP and Partner Staff to Complete Wetland Assessments

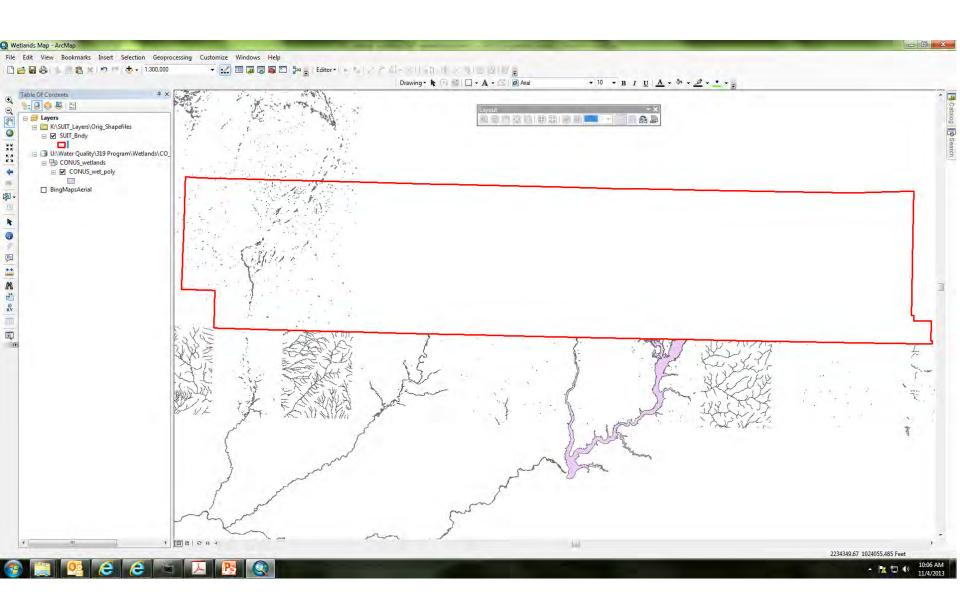
Identify Needed Equipment to Complete
Wetanos Assessment











## Wetlands Assessment

- Assess Wetlands Based on:
  - Function (i.e. Cultural Value, Wildlife Value, etc.)
  - Cultural Value
  - Wildlife Value
- Identify Appropriate Wetland Assessment
  Methodologies That Meet The Goals And
  Objectives of the WOP and Partners.









