Muscogee Creek Nation Wetland Development and Program Plan Project




Yvette Wiley
Muscogee Creek Nation
Developing Southwest Wetland Programs for Tribes
November, 5-7 2013
Isleta Resort and Casino
Albuquerque, NM

EPA Wetland Program Development Grants

EPA Region 6 WPDG Award

Muscogee Creek Nation for FY 2013 (EPA FY)





MCN Wetland Program Development Grant

EPA Funds Monitoring and Assessment

- Landscape Assessment
 - GIS Analysis of landuse & geospacial location of selected wetlands.
- Wetland Program Plan
- Rapid Assessments
 - RAMs field tested and verified on selected MCN wetlands.





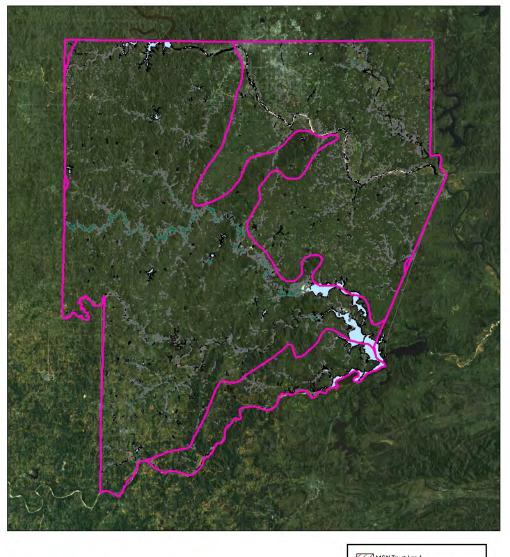
MCN Boundary

4 Level III Ecoregions

- Cross Timbers
- Arkansas Valley
- Central Irregular Plains
- Central Great Plains

4 Level IV Ecoregions

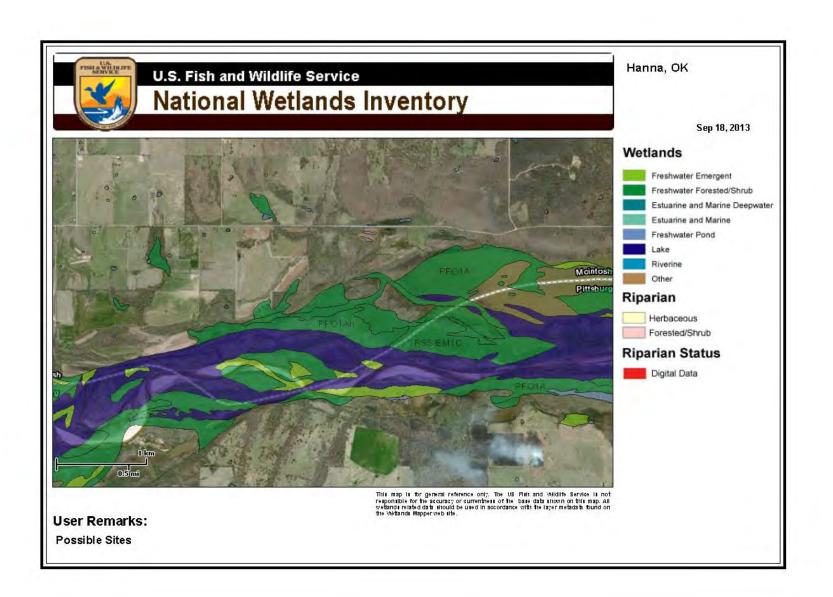












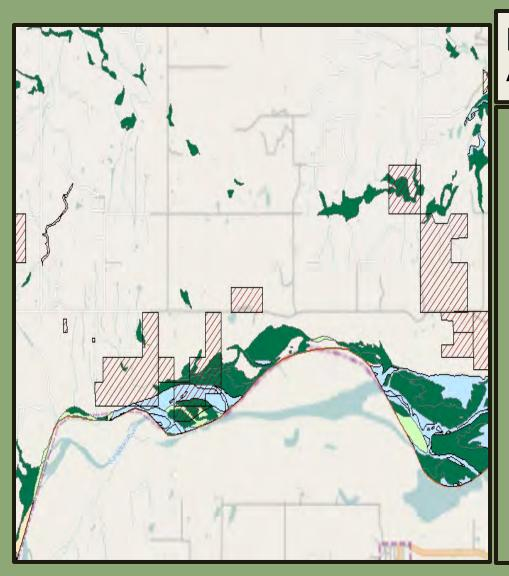
Muscogee Creek Nation Wetland Program

Develop a 3-5 year Wetland Program Plan

- 1. Form Core Inter-Departmental Team
- 2. Team determines priorities for MCN Wetland Protection & Preservation
 - Geospatial Department
 - Legal
 - Realty
 - Planning
 - Cultural and Preservation



Wetland Assessments: Level I



Level 1: Landscape Assessments

- Utilize GIS data to locate, identify and characterize lands surrounding wetlands.
- Gauge of wetland condition in the watershed.

Wetland Assessments: Level II

Level II: Rapid Assessments

- We will utilize a minimum of two different rapid assessment methods that have been developed by other states.
- Purpose is to test methods to determine what works best for this geographical region.
- Will need to calibrate and validate the methods; possibly by using reference wetlands in Oklahoma.
- California Rapid Assessment Method (CRAM)
- Montana Rapid Assessment Method
- Delaware Rapid Assessment Protocol (DERAP)

Expected Outcomes



- MCN wetlands: Identified, classified, and field verified.
- Ecological condition: Measured, tested, and verified.
- Testing RAMs to determine which is most valid for this region.
- Share information so other tribes can utilize RAM for tribal wetland programs.
- Agency Partners: Oklahoma
 Conservation Commission, NRCS,
 USFWLS, Oklahoma State University,
 University of Oklahoma.
- State Tribal Wetland Working Group?

